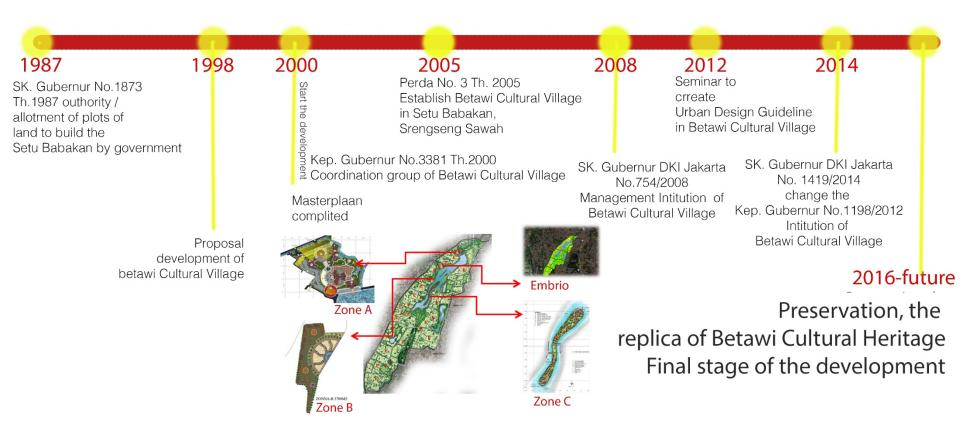
INTRODUCTION

Area: 289 Ha

Population: 21.507 people (4 RW / 50 RT)

Zone A: 3,2 Ha Zone B: 0,37 Ha Zone C: 3,2 Ha Embrio: 2560 m2

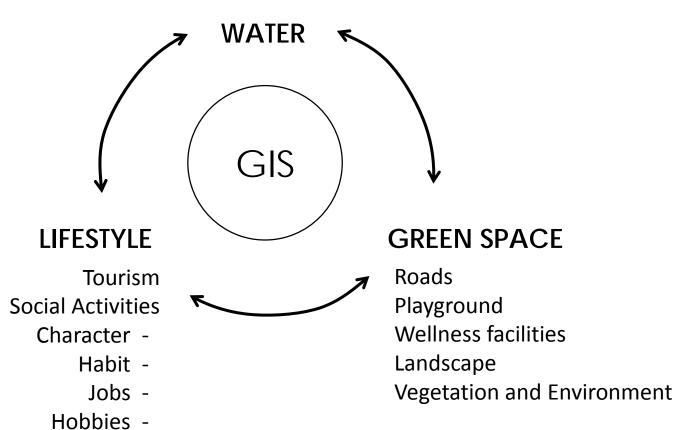


Water Pollution
Water Flow (Land Topography)
Benefit

- Water activity
- Household uses

Water Policies

Water Reservoir



WATER

- Water pollution: Cilliwung River Irrigation
- Recreation Area
- Water policy: PP No. 47
 Tahun 1997 About
 RTRW, Conservation
 Area

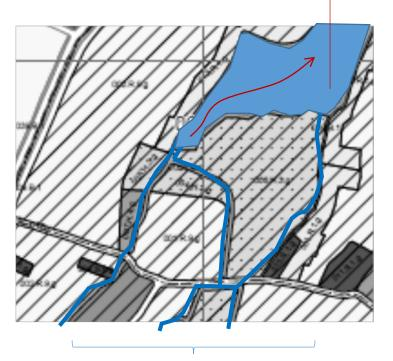
Problem

<u>From Local People</u> Waste discharge into Setu

From Tourist
Leaving trash behind
Increase number of waste







Water flows



Burn the waste



Plant of Water (enceng gondok)



The Flow Is



Natural Canal

GREEN SPACE



Swimming pool





Water polution and green space

Land and air polution



cemetery






LIFESTYLE

Social Life Socialization


happen any where:

- In front of house
- At street
- By the lake
- Fishing pond



Tourism

- Art performance
- Water recreation
- Betawi Culinary
- Betawi House







Living Value

- Symbolic Use of water
- Shoreline as comodity
- Urilitarian use of water





THANK YOU